









South Niagara Planning Update

Graig Uens, City Planner Jan 26, 2016



South Niagara Planning Strategy (2014)



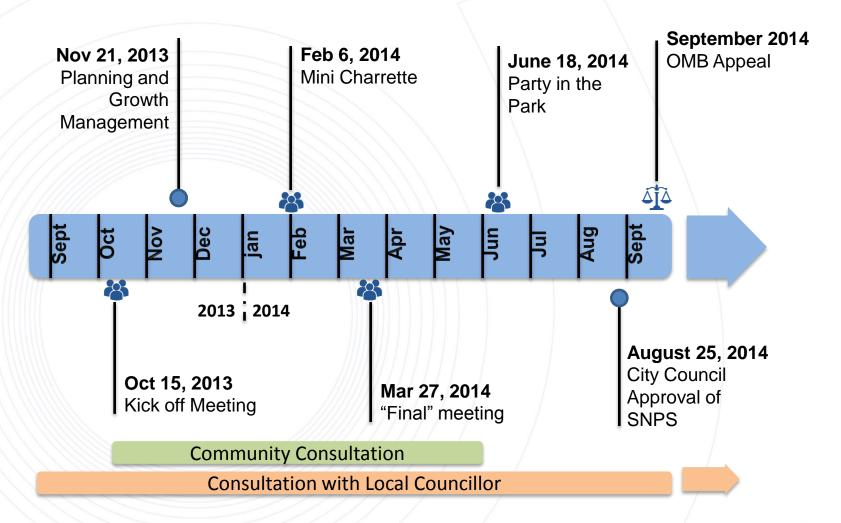


Why a Planning Strategy?

- Official Plan Comprehensive Review / Council Direction
 - Consider mix of employment and residential uses
 - Protect and enhance City services
 - Secure **Built form**, transition and buffering for new development
 - Improve connections (Walking, Biking, Driving)
 - Enhance and Connect Park Spaces
 - Protect views to and from the Fort
 - Reference the area's Contextual and Built Heritage



Study Timeline







What did the Community say?



Kick off Meeting – Oct 15, 2013

Strengths



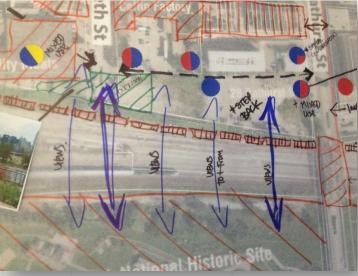
Opportunities





Mini Design Charrette – February 6, 2014
















A multi-use path Front Rail Corridor

Improve Cycling and Pedestrian Connections










Retain Employment opportunities

Limit retail size













Low to Mid Rise Buildings

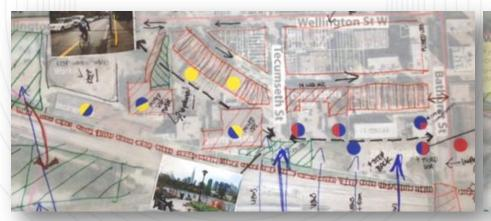
"The Bowl"

Retain Scale and Character

Low Rise 1 - 4 Storeys

Mid Rise 5 - 11 Storeys

High Rise 12+ Storeys

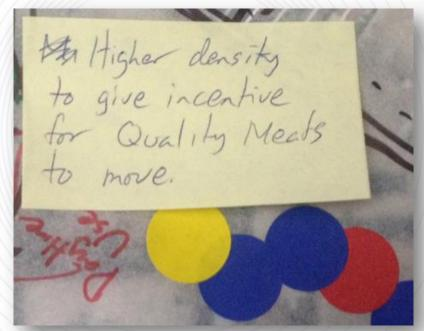









The Future of the Pig Abattoir







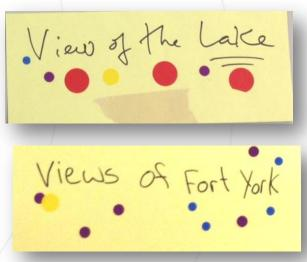
Too many trailers travelling along Terumseth daily. to Quality Meat Packers.





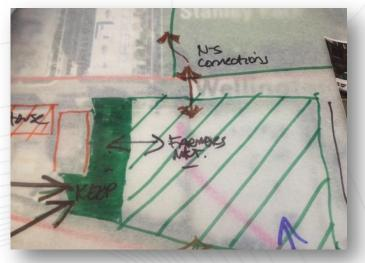
Views to the South Views to the Park Space Views to the Fort











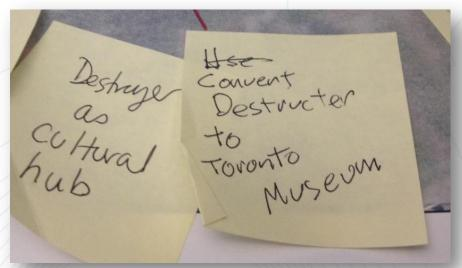


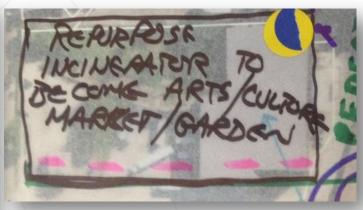












The Incinerator as a Cultural Facility



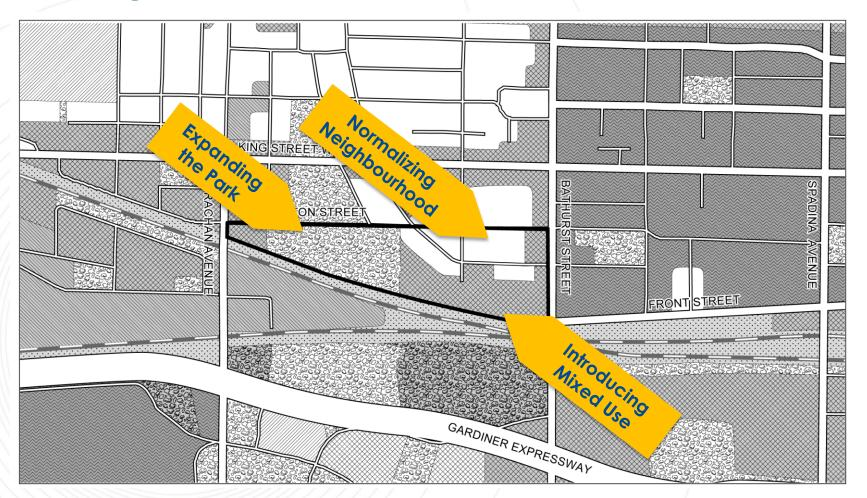




What was Approved by City Council?

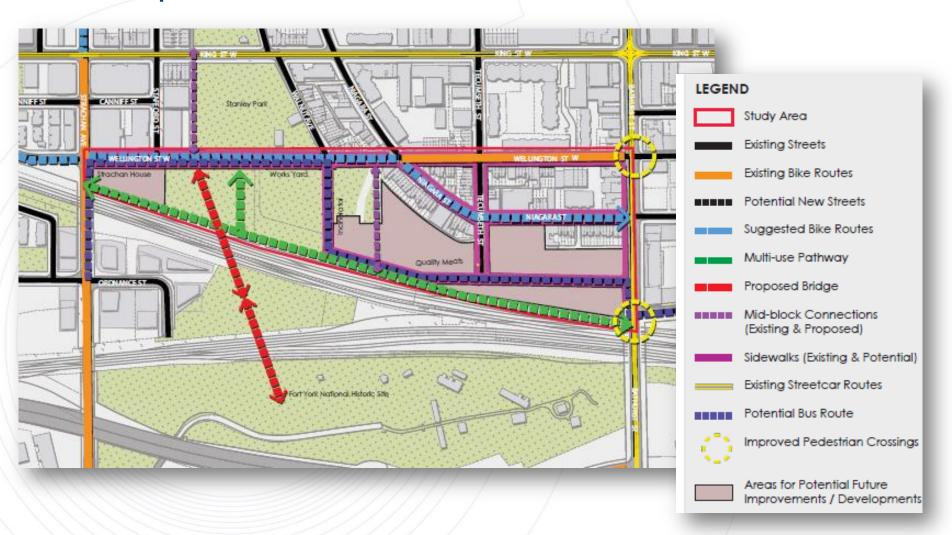


Changes to the Official Plan



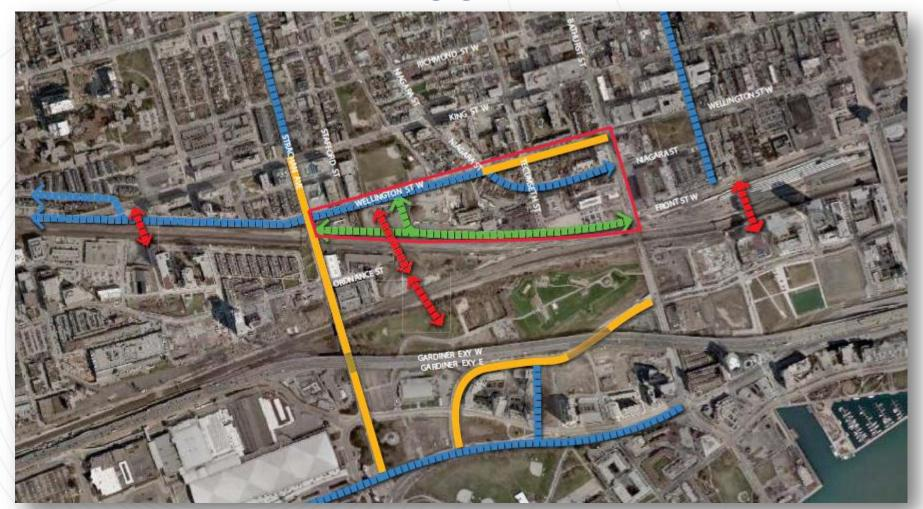


Transportation



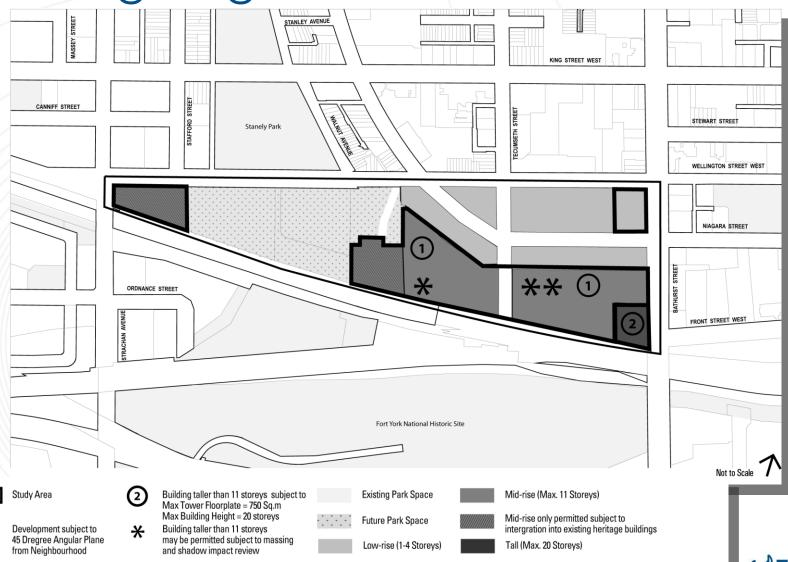


Transportation – Bigger Picture

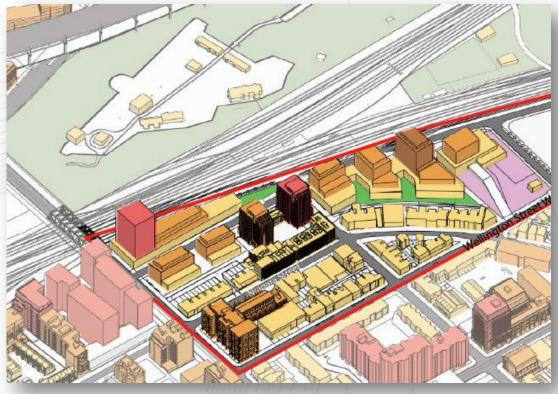


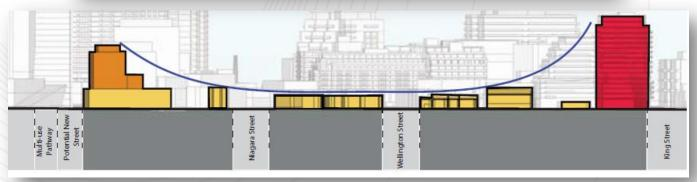


Building Height



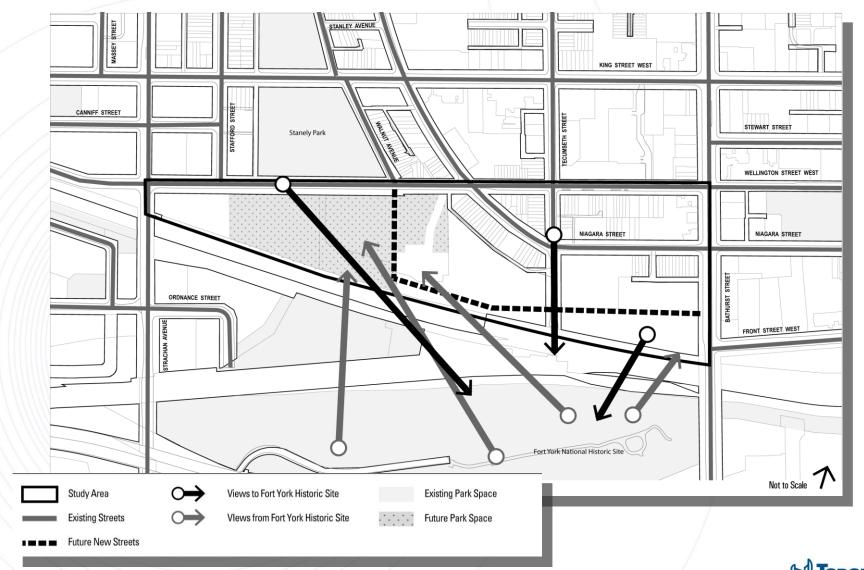
Height Policies and The Bowl



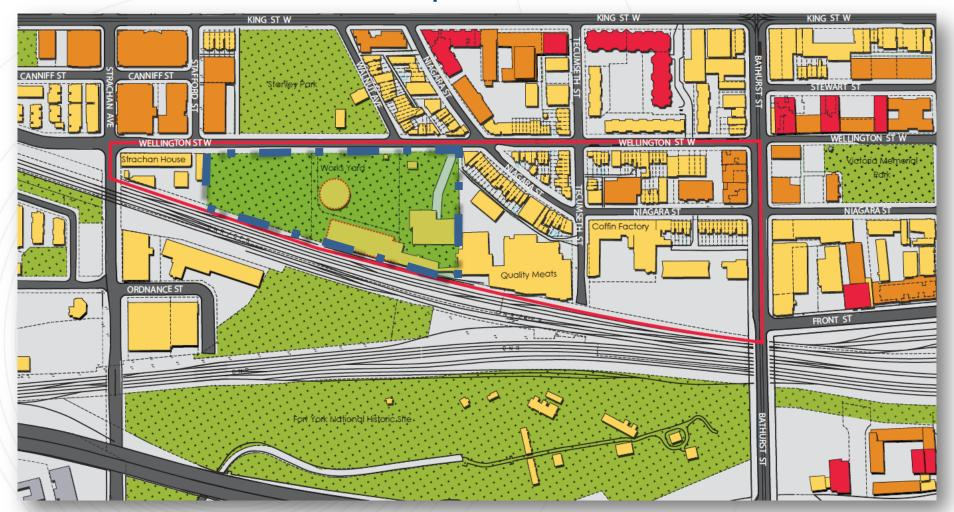




Views to and From the Fort



New Future Park Space





More SNPS Policy / Direction

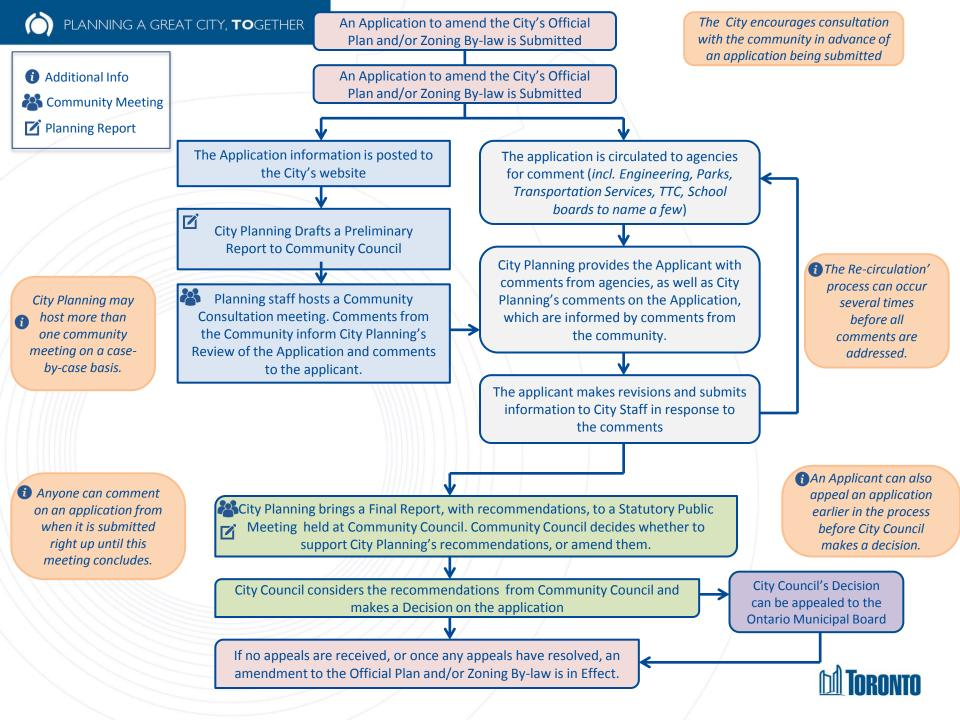
- Protection and Servicing of Community Gardens
- Replacing employment, minimum 1:1 ratio (abattoir/destructor trade-off)
- Unit Mix Minimum 20% 2-Bed and 10% 3-Bed.
- Protection of Heritage Buildings through adaptive reuse
- The Strategy Directed City Staff:
 - Heritage Preservation Services to report back on new Heritage Designation(s)
 - Economic Development to Lead adaptive Reuse of the Incinerator
 - Parks to lead adaptive Reuse of Maple Green Building





What's the Process from here?







What else is happening in the Area?



Fort York Pedestrian and Cycling Bridge





New Development - Coffin Factory





89-109 Niagara

- Zoning By-law Amendment
- •14, 12 Storeys
- 371 Units
- Live / Work
- Restoration of Heritage
 Building Coffin Factory





New Development – 28 Bathurst





www.toronto.ca/planning/28bathurst.htm

28 Bathurst

- Official Plan / Zoning
 By-law Amendment
- •19, 16, 16 Storeys
- 574 Units
- 2,600 sq.m Non-res
- New Public Street
- New Public Park





The Wellington Destructor



Adaptive Reuse of the Destructor

- Look for communication on the redevelopment of this catalyst site early this year.
- Winter maintenance yard status.







Thank You

Graig Uens, City Planner Jan 26, 2016

